

## Country profile:

## Lao People's Democratic Republic

## LDC status



Inclusion: 1971

**Graduation:** Scheduled to graduate in 2026

## Reports and resolutions



#### Inclusion

CDP reports: 1971

GA resolution: A/RES/2768(XXVI)

#### Graduation

CDP reports: 2018, 2021 ECOSOC resolution: E/RES/2021/11 GA resolution: A/76/L.6/Rev.1

Graduation assessment: 2021 Impact assessment: 2021 Vulnerability profile: 2021

Country presentation: 2021 CDP EGM presentation Country statement: 2021 CDP Plenary statement

# Key figures\*

\* Data from the 2021 triennial review

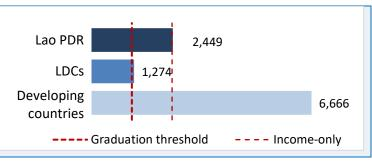
### Gross national income (GNI) per capita\*



Value \$2,449

#### Thresholds:

Inclusion \$1,018 or below Graduation \$1,222 or above Income-only: \$2,444 or above



### Human assets index (HAI)\*




Value: 72.8

**Thresholds** 

Inclusion: 62.0 or below

Graduation: 66.0 or above



#### **HAI indicators\***

#### Under-five mortality rate

÷ i

Value: 45.5 Index: 78.5

Source: UN IAG for Child Mortality Estimation

#### Prevalence of stunting

Value: 31.2 Index: 42.5

Source: UNICEF/WHO/World Bank Joint Child

Malnutrition Estimates

#### Maternal mortality rate



Value: 185 Index: 84.9

Source: UN IAG for Maternal Mortality

#### Gross secondary school enrolment ratio

Value: 65.8 Index: 62.0 Source: UNESCO

Adult literacy rate

Value: 84.7 Index: 79.5 Source: UNESCO

#### Gender parity index for gross secondary school enrolment



Value: 0.94 Index: 89.3 Source: UNESCO

### Economic and environmental vulnerability index (EVI)\*




Value: 27.0

**Thresholds** 

Inclusion: 36.0 or above

Graduation: 32.0 or below



#### **EVI indicators\***

#### Share of agriculture, forestry and fishing in GDP



Value: 17.7 Index: 28.3

Source: UN/DESA, Statistics Division

#### Remoteness and landlockedness



Value: 55.5 Index: 56.9 Source: CDP

#### Merchandise export concentration



Value: 0.25 Index: 17.4 Source: UNCTAD

#### Instability of exports of goods and services



Value: 5.1 Index: 10.2

Source: UN/DESA, Statistics Division

#### Share of population in low elevated coastal zones



Value: 0.0 Index: 0.0 Source: CIESIN

#### Share of population living in drylands

\*4

Value: 0.0 Index: 0.0 Source: CDP

#### Instability of agricultural production



Value: 5.2 Index: 20.0 Source: FA0

#### Victims of disasters



Value: 2.86 Index: 83.5 Source: EM-DAT